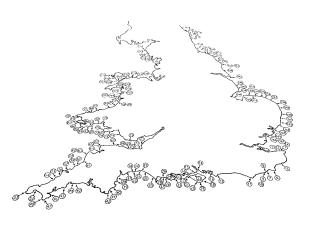
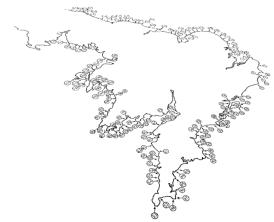
about


"...to Land's End, up the Bristol Channel to near Cardiff, and then along the coast of South Wales to the far end of the Tenby peninsular. The route then follows the Pembrokeshire coast, Cardigan Bay, and the Lleyn Peninsular to the Menai Strait. A brief reconnaissance of Anglesey precedes the continuation along the coast of North Wales, Lancashire, and Cumberland to the Solway Firth. The journey recommences at Berwick and follows the east coast as far as the Thames... from London via the Channel coast..."

After J. A. Steers, *The Coast of England and Wales in Pictures*; Cambridge, 1960.

axe by deflected mouth of seaton shingle slightly spit ... at bay beer chalk cliffs head seaton ... at beer chalk cliffs devon foundered hooken landslip masses of south under ... bay ladram near showing sidmouth stacks ... almost at bar blocking estuary sand teign teignmouth ... and arch caves corbyn cut head in natural permian rocks torquay ... and cliffs composed dart devonian drowned estuary mudstones of slates valley ... bee sands ... point start ... bay cornwall lantivet south ... drowned estuary fowey inland of over polruan river ... dodman the ... and beach black cherts cove deposits eroded gravelly head in killas nellys obliquely of on platform porthallow raised resting rock sandy series slates stratified veryan ... also basse bay beach blown enys formed forms from head horneblende hot in is kennack lizard made of platform point reefs sand schist serpentine storm which with ... along and cove cut detail due erosion faults in is its kynance partly rocks serpentine to ... mount stmichaels ... castellated character emphatic end granite is lands of ... beach perran ... coastline devonian head in indented kelsey newquay slates west ... bay cliffs clifftop devonian fort head in iron-age slates trevelgue watergate ... camel composed country devonian estuary harbour here of padstow rock slates ... age all buildings but dark famous from head headland is mainland of on scattered separated settlement this







tintagel which ... at cut devonian gorge hanging in is mouth of phyllites rocky tintagel upper valley ... along back boscastle cut harbour has into joints land sea ... active bude coast composed cornish culm dipping erosion here in measures north of on progress south steeply ... anticline are basset begins cliffs composed consist culm dips edges hartland limb measures milford mill mouth near of other pinnacle quay sandstone second shore-reefs spekes that towards water where ... along and at culm down fall flowing foot in is limb milford mill mouth of sandstones sharp spekes stream strike syncline water waterfall ... ho pebble ridge westward ... baggy bay forms headland morte point sands that woolacombe ... and bull coast forms hardly in is it jagged morte of point promontory really reefs rightangled shows slates true turn ... almost and at bounded by castle coast end grits hard is it lynton now of parallel road rock rocks rugged runs shales streamless valley wall weathered where with ... at coast composed devon devonian dipping foreland here north of point rocks steeply ... anchor and anticline are at axis beds been being blue by capped cliffs collapse due erosion folded formed have headland horizontal into is lias mainly marine of point produced profile rhaetic rocks shallow somerset to trias undercutting vertical ... at bay bridgwater by coast ledges lias low lower of out picked rock seaweed tide ... island low

mud-flats steart tide ... bay brean carboniferous down limestone of outlier weston ... and breaksea clays coast form lias limestone lower of point ... burrows dunes kenfig sand steel works ... bay beaches gower peninsular pwll-du storm ... along carboniferous cliffs coast cut gower head in limestone peninsular south to well-bedded worms ... and are beds carboniferous carved cliffs coast foxhole gower highly in inclined limestone of peninsular plateau port-eynon slade south-east ... backed bay by drift dunes glacial gower hills of old peninsular red rhossili sand sandstone terrace ... estuary of point river taf wharley ... cliffs coastal cut date foreland fronting geological in line of old recent red sandstone sea ... caldy erosion island marine of plain well-developed ... age bedded cliffs grit in lydstep millstone of point sandstone vertically ... bay beds coastline eroded is lie manorbier nearly of old out red sandstone that vertical ... along been bosherston by eroded fault gash has huntsmans leap pembrokeshire sea verticalfault ... and arch are bridge carboniferous caves cut green head in limestone of pembrokeshire plateau saddle wales ... at bay end gateholm island marloes of west ... island isle midland ordovician point rocks skomer volcanic wooltack ... broad coal haven in measures monocline pembrokeshire sandstone sleek stone ... at cambrian coast cut drowned

interior middle nature of pembrokeshire plateau rocks scenery solva through valley ... and carn erosional ffald head island llidi of outliers ramsey stdavids to ... cliffs gwaelod in llandovery mudstones pwll ... at bay coast cwm eglwys newport pembrokeshire yr ... cemmaes cliffs coastal folding head in mudstones of ordovician south ... aberayron bay cardigan coast new quay of ... coastal foreshore fronting llanrhystyd narrow near plain ... aberystwyth and at mouths of rheidol ystwyth ... aberystwyth alternations consist cormorant cut evenly-bedded grits hereabouts in near of on platform regular rock sea shales shore stack which ... aberystwyth bay by cardigan clarach deflected drowned is misfit near of one running shingle-bar smaller stream this to valleys ... aberystwyth bedding coastal cliffs in mudstones north of planes silurian well-developed with ... barmouth bay enclosing estuary mawddach ro sand-spit wen ... at estuary low mawddach tide ... dome dyffryn fringe harlech morfa mountains of sand-dunes west ... and harlech morfa mountains snowdonian ... creek on marshes talsarnau ... castle criccieth ... at hooked llanbedrog pwllheli sand-spit trwyn ... aber at menai newborough point sand-spit warren ... dinorwic menai port strait ... anglesey boulder-clay church islet llangwyfan of on ... anglesey at bay bays beaches coast complex composed heads here mona of on rocks sandy